

Must also complete a locate report and a data collection report.

Any activities not identified in this document must be submitted for internal review.

plication
plication

Enbridge (Grantor) Fa	cility Information	1									
E	nbridge Entity		Pip	eline Name/Numbe	r Size	Pipeline	Name/Number	Si			
Address for Notice:			<u>.</u>		<u>.</u>						
Address for Notice: Grantor's Representative					Email:						
Grantee Information Owner of Facility or Tem	norary Activity Re	auestina (Consent (Grante	۵)،							
	iporary Activity Ne	questing	consent (Grante	e).							
Address:											
Contact Name:			Telephone No:		Email:						
Excavator/Applica											
	and contact persor	1:									
Address:		_									
Telephone No:			Email:								
Excavator/Applica											
	and contact persor	ı: <u> </u>									
Address:		_	- Email:								
Telephone No:		_	Email:								
Excavator/Applica	nt Information and contact persor										
Address:	and contact person	_									
Telephone No:		_	Email:								
·		_									
Activity Type and Sch	edule A Technica	l Require	ements								
Complete the correspond	ding Schedule A Te	chnical Re	quirements sect	ion for each activity.							
	Complete			Complete	Activity		Complete				
Activity	Related Schedule		Activity	Related Schedule			Related Schedule				
	Scriedule			Scriedule			Scriedule				
n-metallic pipelines S 12 and less	☐ Schedule A1	☐ Sprea	ding soil	☐ Schedule A2	☐ Agricultu ground o	ıral disturbance	☐ Schedule A4				
er optic	☐ Schedule A1	□ Mino	r berms	☐ Schedule A2	□ Vegetati	on control	☐ Schedule A4				
in tile	☐ Schedule A1		restoration	☐ Schedule A2	☐ Air bridg		☐ Schedule A5				
ole (coaxial) / Telephone	☐ Schedule A1	1	, fence posts, P markers and	☐ Schedule A3	□ Wheeled	d or tracked crossing,	☐ Schedule A6				
		signa	ge		including	g compaction					
ctrical below ground	☐ Schedule A1	☐ Electr	ical overhead	☐ Schedule A3	☐ Roads, P Sidewalk		☐ Schedule A7				
nd maintenance							1				
surfacing or re-gravelling)	☐ Schedule A2	□ Ancill	ary installations	☐ Schedule A3							



Crossing Consent

Agreed to by: **Grantee**Per

No change, modification, amendment or alteration of this Consent is permitted by either Party, except for the parts of this document that require data completion.

It is hereby acknowledged that Grantee requests permission to cross and/or be in proximity to Grantor's pipeline right-of-way. Grantor grants its consent to Grantee to do work subject to the following terms and conditions:

- Grantee understands and agrees to the Terms and Conditions as set forth in this document, including Schedule A and Schedule B, as applicable.
- Grantee's signatory is authorized to sign this consent on behalf of Grantee.
- Work and/or Activities must be completed within 14 days of the date of this Consent, unless both Parties agree in writing to extend the date.
- In the event Grantee requires an extension exceeding 14 days to complete their Work and/or Activities, Grantor can extend the consent at their discretion to a maximum of 60 days. The extension authorization must be completed by Grantor and signed by both parties to be valid.

	Print name and title
Enbridge Autho	rization
greed and consented this day of	20
rantor Entity:	
rantor:	
er	Print name and title
rantor Entity:	
rantor: er	
	Print name and title
Extension / Renewal A /ork and/or Activities must be completed within greed and consented this day of	() days.
ork and/or Activities must be completed within	() days. 20
/ork and/or Activities must be completed within greed and consented this day of grantor Entity:	() days. 20
/ork and/or Activities must be completed within greed and consented this day of grantor Entity:	() days. 20



Schedule A1-___

Technical Requirements for Subsurface Installations – Including Drawings and

	A	dditional Term	s and Co	nditions	Where Requ	i <mark>ired</mark>					
		Above	Enbridge Pi	peline Rec	uirements						
I	le (coaxial)/Telephone		cut 🗆 2 ft (0	0.6 m)	HDD ²) $HDB^2 \square 3 \text{ ft}$	(1 m)				
1	allic pipelines NPS 12 er optic service line (n	· ·									
сара	acity) and electrical les	ss than 750 V									
☐ Drai	in tile ³	Oper	cut 🗆 1 ft (0.3 m)	HDD ² □ 10 ft (3 m)	$ HDB^2 \square 3 ft $	(1 m)				
		Below	Enbridge Pi	peline Rec	uirements						
I	le (coaxial)/Telephone		cut 🗆 2 ft (0.6 m)	$HDD^2 \square 10 \text{ ft (3 m)}$	$HDB^2 \square 3 \text{ ft } ($	1 m)				
metallic pipelines NPS 12 and less, and fiber optic service line (not high											
	capacity)										
☐ Elec	trical less than 750 V	Oper	cut 2 ft (0.6 m)	$HDD^2 \square 10 \text{ ft (3 m)}$	$HDB^2 \square 3 ft ($	1 m)				
		conduit for spans of gr	eater than 20	ft (6 m).							
2. Mini	mum clearance for HI	DD and HDB must be ma			or's Facility and Grant	tee's Facility and/or					
I	ntee's bore hole, whic										
	plete Drain Tile inform Terms and Condition										
			iquid pipeline	s ROW, or a	bove and/or below a	n Enbridge liquid pipelir	ne, must				
,	comply with PI-95.										
b)	☐ Confirmed that the activity is in compliance with PI-95 "Second Party Initiated Dig Template," if applicable.										
b) Be installed at an even elevation across the width of Grantor's right-of-way(s) where feasible.c) If required by Grantor, have a tracer line, electronic marker system (EMS) ball markers, radio frequency identification (RFID)											
·	tags or other alternative locate marking method acceptable to industry, installed on Grantee's non-metallic underground facilities.										
d)	d) Grantor's representative will determine, at the time of Grantee's installation, whether below grade markers (such as colored tape) or mechanical protection (such as colored rail ties or concrete blocks) shall be required to be installed above Grantee's Facility in the Crossing Area.										
e)	feasible. Location(s) t	o be agreed to by Gran	tor's represer	ntative.		cation in the Crossing Ar					
f)	hereunder.					nile any Work is being ca					
g)				_		lose to perpendicular as	possible).				
h)	iviaximum unsupport	ed span for any Granto	racility must	. De less tria	11511 (4.5111).						
Drain Tile	Crossing the Pipelin	e(s)									
Complete th	ne minimum required	clearance in the table b	elow for each	tile.							
Requireme	ents										
☐ Minimu	m 1 ft (0.3 m) vertical	clearance for perpendic	cular pipeline,	depending	on MOI (see above ta	able)					
☐ Equipme	ent used must comply	with vehicle crossing re	equirements a	ind the loca	tion must comply with	h minimum clearance re	equirements				
☐ Drainage	e tiles must cross Enbr	idge facilities between	45-90 degree	s (with pref	erence for as close to	perpendicular as possib	ole)				
Drain Tile	Paralleling the Pipe	line(s)									
	Davall				Dow	allal Tilos					
Tile	Location from	el Tiles	Unit of	Tile	Location from	Distance from Edge	Unit of				
Number	Closest Pipeline	Distance from Edge of Closest Pipeline	Measure	Numbe		Distance from Edge of Closest Pipeline	Measure				
							†				
	 	l	 	—	+	 	+				

Requirements Requirements

16 ft (5 m) or greater from t	the edge of the pipeline if parallel to the pipeline and outside the	right-of-way
Equipment used must comp	ply with vehicle crossing requirements and the location must com	ply with minimum clearance requirements
Rev2	Revision date: June 27, 2024	Schedule A1
	Uncontrolled if printed. The most current version is on Sharel	Point.

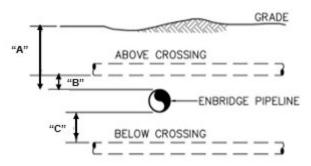


Subsurface Installations

Enbridge Pipeline Information:

ENB Pipeline Name/Number	GPS of Crossing Latitude in decimal degrees	GPS of Crossing Longitude in decimal degrees	Clearance from grade to top of pipeline "A"	Required Minimum Clearance Above ENB Pipeline "B"	Required Minimum Clearance Below ENB Pipeline "C"

Above and Below Enbridge (Grantor) Pipeline



Activity	Details	and	New	Facility	Information
ACTIVITY	Details	allu	IACAA	racility	IIIIOIIIIauoii

Activity on the right of way?	□ yes	⊔ no
Location cleared for activity?	□ yes	□ no
Parallel to pipeline?	□ yes	□ no

Activity duration: $\hfill\Box$ temporary $\hfill\Box$ permanent

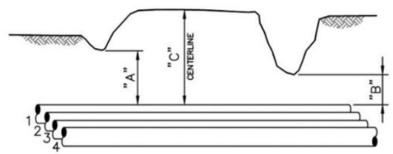
Activity Crossing Pipeline

Pipeline diameter/	size:			☐ inches or	□ NPS						
Facility material ty	pe:	☐ Plastic	☐ Concrete	□ Wood	☐ Other						
	Product conveyed										
☐ Potable water	☐ Grey \	water	☐ Storm sewer	☐ Sanitar	ry sewer	☐ Oilfield water					
□ Nitrogen	☐ Oxyge	n	\square Oilfield steam	☐ Liquefi	ed petroleum gas	\square Liquid or dense phase carbon dioxide					
☐ Crude oil	☐ Crude oil ☐ Multiphase fluids			☐ Liquid	petroleum products	☐ Natural gas liquids					
□ Other:											
Electrical cable vol if applicable:	tage (V),			Conduit dia	meter/size:	☐ mm ☐ inches					
Fiber optic cable		□ ye	s □ no	Conduit dia	meter/size:	☐ mm ☐ inches					
Cable/Telephone		□ ye	s 🗆 no	Conduit dia	meter/size:	☐ mm ☐ inches					
Casing/Conduit material type: Plastic Concrete Other											
Crossing angle of G	Grantor Fa	cility (degree	sible):								
Additional Genera	l Informati	ion (if necess									



Schedule A2-___

Technical Requirements for Activities Impacting Depth of Cover – Including Drawings Road Maintenance (Resurfacing or Re-gravelling) and Ditch Restoration



All measurements to the top of pipe

Minimum Required Clearances											
Drawing Reference	Distance	Unit of	Enbridge	Latitude	Longitude						
A: final ditch clearance	Distance	Measure	Pipeline Number	(decimal degrees)	(decimal degrees)						
A1:											
A2:											
A3:											
A4:											
A5:											
A6:											
A7:											
A8:											
B: final ditch clearance											
B1:											
B2:											
B3:											
B4:											
B5:											
B6:											
B7:											
B8:											
C: final surface clearance											
C1:											
C2:											
C3:											
C4:											
C5:											
C6:											
C7:											
C8:											

Rev 2 Revision date: June 27, 2024 Schedule A2



Schedule A2-

Technical Requirements for Activities Impacting Depth of Cover – Including Drawings

Minor Berms and Spreading or Replacing Soil Fill Material

Activity Details and New Facility Information Activity on the right of way? ☐ yes Location cleared for activity? \square yes \square no Activity duration: \square temporary \square permanent Enbridge Pipeline: GPS coordinates of activity: Lat.___ _ Long_

Requirements for Minor Berms

□ A: Up to 3 ft (1 m) high		A:	Up	to	3	ft	(1	m) high
----------------------------	--	----	----	----	---	----	----	---	--------

 \square B: Not to exceed total depth of cover of 7 ft (2.1 m) above a pipeline

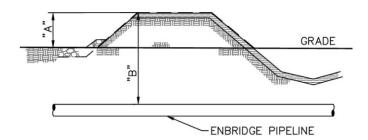
Requirements for Spreading or Replacing Soil Fill Material

	۸.	Locc	than	2	f+	11	m	dor	٦+h	of	244	itions	١.	انوء
ш	Α.	Less	llidii	3	Iι	(T	111	uer	JUL	ΟI	duu	itiona	11	SOII

 $\hfill\Box$ B: Not to exceed total depth of cover of 7 ft (2.1 m) above a pipeline

 $\hfill \Box$ Soil fill material spread on land that is not on a slope

 \Box Equipment used must comply with vehicle crossing requirements and no ground disturbance is involved



ENB Pipeline Name/Number	GPS of Crossing Latitude in decimal degrees	GPS of Crossing Longitude in decimal degrees	Required Minimum Clearance Distance "A"	Required Minimum Clearance Distance "B"	Unit of Measure

Rev 2 Revision date: June 27, 2024



Schedule A3-____

Technical Requirements for Above-Ground Proximity Activities – Including Drawings & Additional Terms and Conditions

		C	x Auditiona	ii reiiiis	and Condi	LIUIIS			
Activity Type:		es, Fence Posts, KF nage	P/MP Markers,	☐ Overhea Commu	d Power Less than nication	60kV,		ncillary or Above-G stallation	Ground
Activity Details and New	/ Facility	/ Information:							
Activity on the right of	f way?	☐ Yes ☐ No	Location Cleared f	or Activity?	☐ Yes ☐ No	Activity Dura	tion:	☐ Temporary	☐ Permanent
Enbridge Pipeline									
Drawing Requirements	– All Pro	ximity Activities							
☐ Complete A for	the ang	le of crossing table	below, if appropriat	te.					
			appurtenances, fence crossing requireme		s, signage and ancil	lary installation	ns in th	e location table be	elow.
Poles, Fence Posts, KP/N	ИР Marl	cers and Signage - 1	Technical Requirem	ents					
Masonry, brick, or stone					nt-of-way.				
·		-	ween 45–90 degrees		•	perpendicular a	as poss	ible (complete A f	or the
angle of crossin	g table k	pelow).							
☐ B: 5 ft (1.5 m) fr	om the	horizontal edge of	a facility (complete B	3 in the location	on table below).				
☐ B: fences parall	el to an I	Enbridge facility mu	ust be off the right-o	f-way and at I	east 10 ft (3 m) fro	m an Enbridge f	acility	(complete B for ea	ach post in the
location table be	elow).								
Overhead Power Less Th	nan 60k\	V and Communicat	ion Installation - Te	chnical Requi	rements				
For transmission pipeline	es, pole	and associated app	urtenance placemer	nts for overhe	ad power lines, tele	ephone lines an	d telec	ommunication ins	tallations:
☐ for transmissio	n pipelir	nes:							
power lines mu the pipelii		ss than 330 ft (100	m) of continuous pa	rallel lines to	the pipeline for cle	arances of less	than 16	60 ft (50 m) from t	he center line of
minimum verti appurtena		rance must be 25 ft	(8 m) from the top	of grade to an	y cable or lines cros	ssing the right-c	of-way	along with any ass	sociated
		iated appurtenance is the greater dista	e must be outside of ance.	the Enbridge	right-of-way or at I	east 33 ft (10 m	n) horiz	ontally away from	ı any Enbridge
Other Ancillary Installat	ion or A	bove-Ground Insta	llation						
Description:									
Technical Requirements:									
Additional Terms and Co	ondition	s							
			ll as best as practical	ble not interfe	ere, impede or restr	ict Grantor's ac	cess to	the Lands, Grant	or's access to
		the operation of Gr	antor's Facility. e ground installation	schall ha ra	and at any time to				
b) If requested b	ov Grant	or, Grantee's above	e ground installation	i silali be remo	oved at any time to				

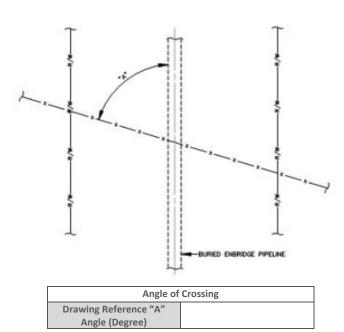
accommodate Grantor's work;

address an emergency situation;

prevent damage to Grantor's Facilities; or

comply with Applicable Laws.

Grantee shall comply with Grantor's request to remove the above ground installation within five business days after receipt of Grantor's request. The above ground installation may be re-constructed by Grantee, at Grantee's own expense, upon obtaining Grantor's written permission.



		Locatio	n	
3 Proximity Activity Description	Distance	Unit of Measure		GPS Coordinates (Lat/Long)
B1:			Lat.	
D1.			Long	
B2:			Lat.	
DZ.			Long	
D2.			Lat.	
B3:			Long	
D.4			Lat.	
B4:			Long	
B5:			Lat.	
DD:			Long	
D.C.			Lat.	
B6:			Long	
D.7.			Lat.	
B7:			Long	
DO.			Lat.	
B8:			Long	

Consent Process - Guide for Field Representatives" for how to complete this table.



Schedule A4-___

Technical Requirements for Agricultural Ground Disturbance and Vegetation Control – Including Additional Terms and Conditions Where Required

Activity Details and New F	acility Inf	ormation		
Activity on the right of way?		□ no		
Location cleared for activity?	•	□ no		
Activity duration:	□ tempo	rary \square permanen	t	
Enbridge Pipeline:				
GPS coordinates of activity: L	at		Long	
Agricultural Ground	Disturban	се		
☐ Facility has more that notification from Er	•	m) depth of cover	and the location has not b	een subject to a low depth-of-cover
☐ Cultivation is less th	an 18" (0.4	5 m) deep below th	ie surface	
☐ Soil disturbance is le	ess than 12'	' (30 cm) deep if it o	does not reduce the earth	cover over the pipeline below the level
when the pipeline w	as constru	cted		
Vegetation Control				
☐ Equipment used mu	ıst comply v	with vehicle crossin	g requirements and no gro	ound disturbance is involved
☐ Burning, brushing, t	ree clearing	g and stump grindir	ng is permissible if it:	
• is no more th	an 1 ft (0.3			
, ,	-	outer diameter of a		
☐ Removal of root sys	tems of tre	es that are less tha	n 5 ft (1.5 m) tall and are lo	ocated within the ground disturbance
zone (prescribed an	id controlle	d areas), but more	than 10 ft (3 m) from an E	nbridge right-of-way



Schedule A5-

Technical Requirements for Air Bridges – Including Drawings and Additional Terms and Conditions Where Required

-			-
Reg	HIIIC	ma	nto
1164	ulle		1163

A: Edge of the footing mat to the edge of pipeline must be a minimum of 5 ft (1.5 m)
B: Timber footing mats must be 8 ft x 10 ft (2.4 m x 3.0 m). Using larger steel framed rig mats requires larger footing mats. The
width of the ramp must be sufficient to accommodate equipment. Additional footing mats must be staggered so that loads are
effectively spread across the footing mats.

☐ C: Overlap of rig mats to the footing mat for air bridges must be a minimum of 2 ft (0.6 m)

☐ D: Minimum depth of cover must be 3 ft (1 m)

☐ The ramp must be perpendicular to the facility

An air bridge is not required if there is more than 10 ft (3 m) of depth of cover and the vehicle weight is less than 56,000 lb (25,400 kg) per axle or for a tracked vehicle less than 60,000 lb (27,270 kg).

Note that some regions might have more stringent weight requirements for specific pipelines.

Note that Schedule A6 is not necessary for vehicles crossing on an air bridge.

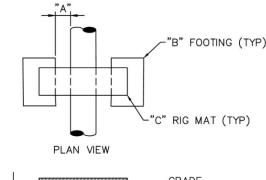
Additional Terms and Conditions

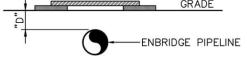
- a) Air bridge specifications represent the minimum requirements. Applicant is responsible for the design.
- b) Vehicles or equipment using the crossing must proceed slowly and with caution to minimize the impact loading.
- c) On completion of construction, the contractor must remove the bridge and restore the area to the satisfaction of Enbridge.
- d) Mat dimensions provided are a minimum area needed. Larger area mats are acceptable provided minimum clearance from the pipeline is maintained.
- e) The pipeline must be day-lighted and confirmed or located and confirmed by probing as directed by the Field Representative.
- f) Rig mats cannot be used in lieu of an air bridge without an engineering assessment.

Above Surface – Temporary

Air Bridges

Activity Details





Distances					
Drawing Reference	Distance	Unit of Measure			
A:					
B:					
C:					
D:					

Rev 2 Revision date: June 27, 2024 Schedule A5



Schedule A6-____

Technical Requirements for Vehicle Crossings/Access – Including Additional Terms and Conditions

Crossings

The following terms and conditions are applicable to all temporary equipment or vehicle crossings:

- ☐ Grantee shall stay 16 ft (5 m) away from Grantor's Facility at all times except at the approved temporary equipment crossing location.
- ☐ The approved temporary crossing location shall be over straight pipeline only and to a maximum width of 25 ft (8 m) on either side of the GPS coordinates as specified in the table below.

	Enbridge Pipeline Name/Number		GPS Coordinate In decimal o		
1		Lat.		Long	
2		Lat.		Long	
3		Lat.		Long	
4		Lat.		Long	

3	3				Lat.		Long
4	1				Lat.		Long
Par	rallel Access						
The	following terms a	nd conditions are	applicable to a	II temporary equ	ipment or vehicle	parallel access:	
	☐ Grantee shall st	ay 16 ft (5 m) awa	y from Grantor	's Facility at all tir	nes.		
	☐ The temporary a	access is approved	between GPS o	coordinates point	s 1 and 2 below:		
1	: Lat.:	Lon	j	2:	at.:	Long:	
All e	equipment or vehi	cles must meet the	e technical req	uirements for ea	ch crossing or para	allel access location.	
		Wheeled Ve	ehicles			Tracked V	/ehicles
		Must have	at least 4 ft (1	.2 m) cover over	Grantor's facility at	t the crossing location	n and:
□w	heeled vehicles m	ust not exceed 20,	000 lb (9,072 k	g) per axle	☐ tracked vehicle	es must not exceed 20	0,000 lb (9,072 kg) total weight
			Where there is	s a confirmed dep	oth of cover of at le	east 10 ft (3 m):	
□w	heeled vehicles m	ust not exceed 56,	000 lb (25,400	kg) per axle	☐ tracked vehicle	es must not exceed 60	0,000 lb (27,270 kg) total weight
			, ,	0, 1			, , ,
Equ	uipment Approve	ed for Use					
he f	ollowing equipmer	nt is approved for u	ise by meeting	the above criteria	a or if it is preappro	oved on known opera	ator/known equipment list.
#	Vehicle Type	Manufacturer	Model	Gross Weight (Tracked)	Per Axle Weight (Wheeled)	Equipment Description	Preapproved*
	□ wheeled						Yes if checked:
1	□ tracked						☐ Confirmed on list☐ Equipment Photographed
1	☐ compaction			 □ lb □ kg	 ☐ Ib ☐ kg		Depth of Cover
	☐ hand-held						
	☐ wheeled						Yes if checked:
2	☐ tracked						☐ Confirmed on list☐ Equipment Photographed
	☐ compaction ☐ hand-held			□ lb □ kg	□ lb □ kg		Depth of Cover ☐ Feet
	□ nand-neid						☐ Meters
	☐ wheeled						Yes if checked: ☐ Confirmed on list
3	□ tracked						☐ Equipment Photographed
	☐ compaction ☐ hand-held			□ lb □ kg	□ lb □ kg		Depth of Cover ☐ Feet
							☐ Meters Yes if checked:
	□ wheeled						☐ Confirmed on list
4	☐ tracked ☐ compaction						☐ Equipment Photographed
	☐ hand-held			□ lb □ kg	□ lb □ kg		Depth of Cover ☐ Feet ☐ Meters
		l	l				☐ Meters
Cor	mpaction and Vil	oratory Equipme	nt				
Add	ditional Requireme	ents for Compactio	n and Vibrator	y Equipment:			
	☐ Drive or ride	e-on compaction a	nd vibratory eq	uipment is allow	ed within 1 m (3 ft)) horizontal distance	of a pipeline if all the
	_	onditions are met:					
		atory mechanism					
		an 20,000 lb (9,072		wa facility of the			
	more t	han 4 ft (1.2 m) cov	ver over Granto	or's facility at the	crossing location		

☐ within 2 ft (0.6 m) vertical and horizontal clearance of the pipeline
☐ within 2 ft (0.6 m) vertical and 1 ft (0.3 m) horizontal clearance of the pipeline with Grantor's representative present on-site

* Preapproved Known Operator/Known Equipment List

Hand-held compaction equipment (including vibratory equipment) is allowed:

 Verified by:
 Date
 Time:
 Preapproved number:

 Rev 2
 Revision date: June 27, 2024
 Schedule A7



Schedule A7-___

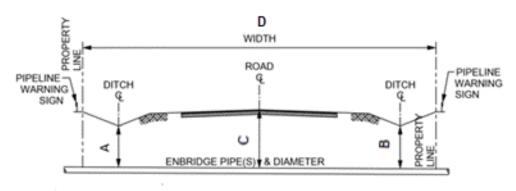
Technical Requirements for Roads, Pathways, Sidewalks – Including
Drawings and Additional Terms and Conditions Where Required
**NOTE: Engineering approval is required for use of Schedule A7 prior to issuing consent

Residential/Landowner Roads, Pathways, Sidewalks (Non-commercial purposes)

Activity Details and New Facility Information:

Rev 2

Activity on the right of way?	☐ Yes ☐ No	Location Cleared for Activity?	☐ Yes ☐ No
Type of Installation:	☐ Road ☐ Driveway ☐ Sidewalk ☐ Pathway	Usage	☐ Private
Surface Material		Crossing Angle (degrees)	



	ed Minimum Clearances nts to the top of pipe - A, B, C)	
Drawing Reference	Distance	Unit of Measure
A: final ditch clearance		
B: final ditch clearance		
C: final surface clearance		
D: width of road		

	D: width of road			
Drawing Requirements – All Ac	tivities			
☐ Complete A & B for the ditch	clearances, if appropriate			
☐ Complete C for the final surfa	ace clearance at center of road			
\square Complete D for the width of	the road			
☐ Equipment used must compl	ly with vehicle crossing requirement	nts		
Technical Requirements				
\square A: Minimum depth of cover	at the center of the ditch over Gra	antor's pipeline must be: 🗆	\square meters \square feet, or \square N	I/A
\square B: Minimum depth of cover	at the center of the ditch over Gra	antor's pipeline must be: \Box	\square meters \square feet, or \square N	/A
☐ C: Minimum depth of cover pipeline must be:	at the center of the road, path or \square meters \square feet	sidewalk over Grantor's		
	t an angle between 45–90 degrees	(with preference for as close to p	ernendicular as nossible	e (comple
the angle of crossing in th	_	(with preference for as close to p	er periarearar as possion	e (compre
-	ly with vehicle crossing requirement	nts		
Additional Terms and Condition				
Site specific conditions provided	d by Grantor's Engineer for the ins	tallation/activities:		
□				
–				
Technical Revi	iew and Approval			
Approver name	e:	Date:	20	

Revision date: June 27, 2024 Schedule A7



Terms and Conditions

WHEREAS Grantor owns the Grantor's Lands at the location and/or holds one or more rights-of-way for Facilities on such Lands and/or owns Facilities within the Grantor's Lands identified in Schedule A; and

WHEREAS Grantee has requested and Grantor hereby grants permission to Grantee to perform certain Work and/or Activities on the Lands, including the Crossing Area, in accordance with the terms and conditions as described herein and in Schedule A and Schedule B as applicable.

NOW THEREFORE THIS CONSENT WITNESSES that in consideration of the premises, mutual covenants and consents herein contained, the Parties agree that their respective operations in the Crossing Area shall be governed by this Consent as herein described.

METHOD OF INTERPRETATION

Unless a term or provision, if acted upon, would result in violation of any Applicable Laws (all capitalized terms are defined in 24. Definitions) the following shall apply:

- a) If Schedule B is applicable, then if any term or provision contained in the body of this Consent conflicts with a term or provision contained in Schedule B, the term or provision in Schedule B shall prevail.
- b) If any term or provision contained in the body of this Consent or in Schedule B conflicts with a term or provision contained in Schedule A, the term or provision in the applicable Schedule A(s) shall prevail.
- c) In this Consent, words importing the singular include the plural and vice versa; words importing the masculine gender include the feminine and vice versa; and words importing persons include firms or corporations and vice versa.
- d) Words such as "hereto", "thereto", "hereof", and "herein", when used in this Consent, shall be construed to refer to provisions of this Consent.
- e) The headings of all sections of this Consent, including the Schedules, are inserted for convenience of reference only and shall not affect the meaning or construction thereof.

SCHEDULES

This Consent including the recitals and the attached Schedules, which, shall form part of the Consent, shall be terms and conditions agreed to by Grantor and Grantee:

Schedule A – Technical Requirements – including Drawings and Additional Terms and Conditions Where Required

Schedule B – Required Terms and Conditions for Commercial Applicants

Schedule C - Intentionally left blank

Schedule D - Consent Deviation Addendum

ADDITIONAL WORK AND/OR ACTIVITIES

Installation of any Facility or the need for any Work and/or Activities other than those set in the application shall require a separate Consent.

NO LAND RIGHTS

This Consent does not confer on or upon Grantee any rights to or in the Lands. Grantee agrees not to file any caveat, notice, caution or other document whatsoever with any Land Titles or Registry office or to otherwise encumber Grantor's title to the Lands or Grantor's easements registered against the Lands.

5. CONDITIONS APPLICABLE TO GRANTEE'S WORK AND GRANTEE'S FACILITY

When Grantee conducts Work and/or Activities in the Crossing Area, the following terms and conditions shall apply:

- a) Grantee shall carry out all Work and/or Activities in the Crossing Area in a proper and diligent manner and in accordance with good engineering and construction practices.
- b) Grantee shall ensure that the Work and/or Activities are carried out in accordance with the technical details that are set out in this consent, including in all applicable schedules.
- c) Grantee will at all times provide direct supervision of any of its contractors, consultants, or other agents performing Work and/or Activities on the Lands, including within the Crossing Area, relating to Grantee's proposed Facility. Grantee shall provide a supervisor to direct all Grantee's Work.
- d) Grantee shall ensure that the weight of any equipment crossing above Grantor's Facility will not cause any damage to Grantor's Facility.
- e) The whole of the cost of the Work and/or Activities with respect to Grantee's Facility in the Crossing Area shall be borne by Grantee. Grantor shall not be responsible for any costs or expenses for the Work and/or Activities in respect of Grantee's Facility.
- f) Prior to accessing Grantor's Lands, including the Crossing Area, Grantee shall be responsible for obtaining and maintaining, at Grantee's sole cost and expense, all permits, approvals or licenses, as the case may be, under Applicable Laws, required to conduct the Work and/or Activities in respect of Grantee's Facility. Grantee shall also be responsible for obtaining, at its sole cost and expense, all necessary approvals, consents and permits from any other parties with an interest in the Lands.
- g) Where applicable, Grantee shall be liable for and responsible to pay all taxes, rates and assessments of every description whatsoever that may be imposed by any lawful authority by reason of the presence of Grantee's Facility in the Crossing Area, or by reason of this Consent or of anything done by Grantee pursuant to this Consent. In addition, Grantee shall indemnify Grantor from and against all such taxes, rates and assessments in respect of Grantee's Facility.
- h) Grantee is responsible for proper and timely maintenance of its Facilities, including but not limited to integrity and leak checks.
- i) Grantee shall do all things that in Grantor's reasonable opinion are necessary to ensure that Grantor's coating, cathodic protection and AC mitigation of Grantor's Facility or any part thereof are not damaged or adversely affected as a result of Grantee's construction, operations or subsequent application of cathodic protection by Grantee to Grantee's Facility.
- j) If Grantee's construction affects Grantor's existing cathodic protection and AC mitigation test facilities within the Crossing Area, all costs associated with the relocation of the cathodic protection and AC mitigation test facilities shall be borne by Grantee. Relocation of the cathodic protection and AC mitigation test facilities shall be completed by a Grantor approved contractor.
- k) Grantee shall have available at the Crossing Area a fully executed copy of this Consent including Schedules to the Consent.
- Grantee acknowledges unattended open excavations can present a serious hazard to people, equipment and wildlife. In the event of an open excavation, Grantee shall ensure the excavation is clearly marked, blocked or safeguarded accordingly by fence, barricade, guardrail or other effective method. Grantee shall also erect warning signs around the excavation area.
- m) Grantee is responsible to verify and confirm any information, including without limitation all technical details and requirements it requires to perform its Work and/or Activities safely, in accordance with Applicable Laws and in accordance with this Consent.



n) Where Grantee's Work and/or Activities require Grantee to excavate soil, if such excavated soil cannot be used to backfill the excavation for any reason, Grantee shall remove and dispose of such excavated soil in accordance with Applicable Laws at Grantee's cost and expense. Grantee shall backfill the excavated area with appropriate backfill.

6 GRANTOR'S RIGHTS

- a) Grantor's Representative(s) shall have the authority to stop Work at any time due to safety, environmental or operational concerns and/or unforeseen circumstances or Emergency events.
- b) Grantor's attendance on-site to ensure compliance with any conditions or provision set out in this Consent shall not be interpreted as constituting or creating any assignment of Grantee's responsibilities at law or under the Consent. Grantee remains at all times responsible for its own Work, processes and supervision of its personnel.
- c) Grantor shall have the right to have Grantor's Representative on-site at any time Grantee Group access or use or perform Work and/or Activities on Grantor's Lands, including within the Crossing Area. Grantee agrees that it shall not commence any Work and/or Activities on Grantor's Lands, including within the Crossing Area, unless and until Grantor's Representative is on-site and has staked and marked Grantor's Facility.
- d) Grantee shall cover Grantor's Facility with such quality and quantity of backfill material as is specified by Grantor's representative prior to Grantee commencing backfilling operations for all ground disturbance activities including hydrovac. Compaction during backfill shall be conducted with hand held tools only. Any vibratory activity, for the purposes of backfilling, shall only be conducted with hand held equipment (such as walk behind wacker-packer). Grantee shall, as soon as it is reasonably practical after the completion of Grantee's Work in the Crossing Area, restore the surface of the Crossing Area as closely as is practical to the condition in which it existed immediately prior to the Work being commenced.

COMPLIANCE WITH LAWS

Grantee and Grantor shall comply with all Applicable Laws.

8. ENVIRONMENTAL OBLIGATIONS

Notwithstanding anything contained within the Consent, if at any time during the Work, Grantee Group suspects, encounters or causes to be released, on the Lands, including the Crossing Area, any contaminant, pollutant, waste, hazardous material, toxic substances, radioactive substances, petroleum or its derivatives, by-products or other hydrocarbons, dangerous substance or dangerous goods all as defined or identified in or pursuant to any Applicable Laws ("Contaminated Material"), Grantee shall:

- a) Promptly notify Grantor of the suspected Contaminated Material;
- b) Where Grantee Group's Work and/or Activities cause a release of, contributes or is attributable to the Contaminated Material, Grantee shall, at its sole cost and expense:
 - (i) Excavate any suspected (but not yet confirmed) Contaminated Material only to the extent reasonably required to complete the Work and/or Activities in accordance with Applicable Laws and backfill impacted areas with clean soil material.
 - (ii) Be liable for any Contaminated Material attributable to Grantee or Grantee Group while accessing or making use of Grantor's property, including the Crossing Area, or pertaining to Grantee's Work and/or Activities and Grantee agrees to indemnify Grantor for any costs, claims, losses or damages with Grantor incurs or suffers or becomes liable for arising from such Contaminated Material: and
 - (iii) Where required under Applicable Laws, be responsible and liable for notifications and follow-up actions under the applicable environmental legislation, regulations and/or codes, pertaining to its access, use and Work and/or Activities on Grantor's Lands, including the Crossing Area.
- c) Grantor permits Grantee to place or spread clean soil material on the Crossing Area on the condition that Grantee does so at its own cost. Grantor shall not be responsible to Grantee if the soil material causes or results in ground subsidence, weeds or other vegetation, soil borne disease, erosion or otherwise that impacts the Lands or the Crossing Area.

9. EMERGENCY EVENTS

- **9.1** If Work and/or Activities are required in an Emergency by either party, that party shall commence the necessary Work and/or Activities and shall forthwith give the other party's representative verbal notice of the Emergency and necessary Work and/or Activities and shall forthwith give written notice pursuant to section 15.
- **9.2** If at any time while Grantee is conducting its Work and/or Activities, physical contact is made with any of Grantor's Facilities, Grantee must immediately:
 - a) Stop Work; and
 - b) Notify Grantor's Field Representative.

10. LIABILITY AND INDEMNITY

- 10.1 Grantee acknowledges that Grantor makes no representations or warranties in respect of the condition of the Lands, including the Crossing Area. Grantee Group shall access and use Lands, including the Crossing Area, pursuant to this Consent entirely at Grantee Group's own risk. Grantor shall not be responsible for or liable to Grantee for any defects, deficiencies or otherwise in, on, under, over or upon the Lands, nor shall Grantor be responsible for or liable to Grantee for any delays or other adverse impacts suffered by Grantee as a result of such defects, deficiencies or otherwise in, on, under over or upon the Lands.
- 10.2 Grantee agrees that Grantor and its affiliates, subsidiaries, successors and assigns and each of their respective directors, officers, employees, contractors and agents (collectively the "Grantor Indemnified Parties") shall not be liable for any Claims whatsoever suffered by Grantee Group, or other party, resulting from or arising out of Grantee Group's access or use of the Grantor's Lands, including the Crossing Area.
- 10.3 Grantee shall be liable to, indemnify and hold harmless the Grantor Indemnified Parties from any Claims suffered or incurred by any of Grantor Indemnified Parties caused by or arising out of Grantee Group's acts or omissions in respect of (i) Grantee Group's Work and/or Activities, (ii) Grantee Group's use of the Crossing Area or (iii) arising from Grantee's breach of this Consent, except to the extent such Claims are caused by the negligence or willful misconduct of Grantor.
- 10.4 Notwithstanding anything else contained herein, Grantor shall not be responsible or liable for any errors or omissions in any Grantor information provided to Grantee, nor for Grantee's use of or reliance upon such information. Grantee relies on such information entirely at its own risk. For greater certainty, the location and depth of cover of Grantor's Facility must be positively confirmed by Grantee prior to any ground disturbance.
- 10.5 This Article 10 shall survive the termination of this Consent.

11. REQUIRED INSURANCE

11.1 Throughout the Term of this Consent, the Grantee and any Grantee contractor that performs any activities under this consent shall maintain in full force and effect insurance coverage in types and amounts which are consistent and customary for comparably situated landowners and/or contractors.



- **11.2** Evidence of Insurance. Upon request of Grantor, Grantee shall provide to Grantor (or Grantor's designated representative) Certificate(s) of Insurance evidencing Grantee's compliance with this section 11. "Certificate Holder" shall be Grantor.
- **11.3** Insurance Costs. Grantor will not be responsible for any premiums, deductibles, self-insured retentions, self-insurance or any other costs for the insurance provided by or on behalf of Grantee.
- **11.4** Effect on Indemnity Obligations. Except as required by applicable law, Grantee's compliance with the obligations under this section 11 shall in no way limit or replace the indemnity and other obligations of Grantee contained elsewhere in this Consent.

12. REMEDY ON DEFAULT

Without in any way limiting the liability of Grantee hereunder and without overriding, limiting or abating Grantee's indemnity obligations hereunder, in the case of default by Grantee in carrying out any of the provisions of this Consent, Grantor may give notice thereof to Grantee. If Grantee fails to commence to remedy such default within 5 days after receipt of such notice and diligently complete such remedy thereafter, Grantor may (a) take such steps as are appropriate to remedy such default and Grantee shall be liable for and shall pay all reasonable costs and expenses incurred by Grantor in remedying to remedy the default or (b) revoke its Consent granted hereunder until such time the default is remedied by the Grantee to the Grantor's satisfaction. Any costs or expenses incurred by the Grantor under this Section 12 shall be payable by Grantee within 30 days of receipt of Grantor's invoice.

13. DAMAGES

Without in any way limiting the liability of Grantee hereunder and without overriding, limiting or abating Grantee's indemnity obligations hereunder, the cost and expense to repair any damages to Grantor's Facility resulting from Grantee's Work and/or Activities shall be Grantee's sole responsibility and Grantee shall be responsible to pay to Grantor all costs and expenses Grantor incurs to repair such damage to Grantor's Facility. Such costs and expenses shall be payable by Grantee within 30 days of receipt of Grantor's invoice(s).

Any damages to the Lands, including the Crossing Area, resulting from Grantee's Work and/or Activities shall be promptly repaired by Grantee at its sole cost and expense to the satisfaction of Grantor, acting reasonably. If Grantee fails to repair any such damage promptly and with dispatch, Grantor may make or cause to be made the necessary repairs and the entire costs thereof shall be charged to and paid by Grantee. Such costs and expenses shall be payable by Grantee within 30 days of receipt of Grantor's invoice(s).

14. TERMINATION AND ABANDONMENT

Termination

- 14.1 The rights and obligations of the Parties under this Consent shall terminate as follows:
 - a) 14 days from the date of the Consent set out on page 2 if Grantee has not completed the Work and/or Activities permitted hereunder unless the parties have agreed in writing to an extension to the Expiry Date.
 - b) Upon the removal of all Grantor's Facilities or Grantee's Facilities from the Crossing Area and the completion of any remediation/reclamation work required by Applicable Laws and under this Consent, except for those obligations and liabilities incurred prior to the termination of this Consent and/or those that survive the termination of this Consent.

Abandonment of Grantee's Facility

- 14.2 Where Grantor is a registered owner of the Lands, Grantor may in its sole discretion, acting reasonably, require Grantee, as part of Grantee's abandonment activities and application, and at Grantee's own cost, to remove Grantee's Facility from the Lands, including the Crossing Area, and return the Crossing Area to a condition as close as reasonably practical to the condition in which it existed immediately prior to the Work and/or Activities performed by Grantee under this Consent. In the event the Grantor and Grantee have entered into an easement agreement in respect of the Lands where the Crossing Area is located, should this section 14.2 conflict with the easement agreement, the easement agreement shall prevail.
- **14.3** Grantee agrees that it will provide Grantor with written notice of its abandonment application and any Order it is granted for the Abandoned Pipeline/abandoned Facility.

15. NOTICES

Notices shall be in writing and shall be sent to the Parties at the addresses for notice set out on the first page of this Consent. Notices shall be governed as follows:

- a) Either Party may from time to time change its address for notice by giving notice to the other Party.
- b) Unless otherwise indicated in this Consent, all notices authorized or required to be given hereunder or made necessary by the terms hereof shall be in writing and may be delivered by hand, courier or registered mail, or sent by electronic mail. If delivered by hand, courier or registered mail, the notice shall be deemed to have been received on the day on which it was delivered, or if delivered after regular business hours, it shall be deemed to have been received on the following business day. If sent by electronic mail, the notice shall be deemed to have been received on the business day following the day it was sent.
- c) No notice shall be effective if mailed during any period in which postal workers are on strike or if a strike of postal workers is imminent and may be anticipated to affect normal delivery thereof.
- d) Notwithstanding the foregoing, to the extent described in this Consent, Grantor's and Grantee's representatives or designated alternates shall have the right and authority to make, give or receive any notice, information, direction or decision required in conducting Work and/or Activities hereunder.

GOVERNING LAW

This Consent shall be governed and construed in accordance with the laws of the State in which the Grantor's Facility is located and the laws of the US as applicable therein.

17. ASSIGNMENT

Grantee shall not assign or transfer, in whole or in part, this Consent or the rights and obligations granted hereunder without first obtaining the written consent of Grantor and such consent shall not be unreasonably withheld.

Should Grantor grant its consent to Grantee to assign this Consent, Grantor may require Grantee and the assignee to execute an assignment and assumption agreement, novation agreement or other such appropriate form of agreement as applicable.

Together with any request for such consent, Grantee shall provide Grantor with the assignee's written confirmation that the assignee has read and understands the terms and conditions of this Consent and agrees to be bound by them.

18. ENUREMENT

This Consent shall enure to the benefit of and be binding upon the Parties, their heirs, executors, administrators, successors and permitted assigns.

19. TIME IS OF THE ESSENCE

Time shall be of the essence in respect of this Consent.

20. WAIVER



No waiver of any breach of a covenant or provision of this Consent shall take effect or be binding upon a party unless it is expressed in writing. A waiver by a party of any breach shall not limit or affect that party's rights with respect to any other or future breach.

ENTIRE CONSENT

This Consent sets forth the entire agreement between the Parties hereto and shall be deemed to have superseded any and all previous consents and understandings, whether written or oral, between the Parties pertaining to Grantee's crossing contemplated herein including Grantee's Work and/or Activities.

No change, modification, amendment or alteration of this Consent shall be valid unless it is in writing and signed by the authorized representative(s) of the parties hereto.

22. EXECUTION / DELIVERY OF CONSENT

This Consent may be executed in any number of counterparts, and may be delivered originally or by Portable Document Format (PDF) and each such original, or PDF copy, when so executed and delivered shall be deemed to be an original and all of which taken together shall constitute one and the same instrument.

SEVERABILITY

Any term or condition herein which is held to be void, null, invalid, illegal or unenforceable shall be ineffective to the extent of such prohibition or unenforceability and shall not invalidate or affect any of the remaining terms or conditions of this Consent.

24. DEFINITIONS – Unless Modified in Schedule B

- a) "Abandoned Pipeline" means a pipeline taken out of service permanently but left in place.
- b) "Activities" mean temporary activities conducted by Grantee including without limitation temporary work space, temporary access and temporary equipment/vehicle crossings.
- c) "Consent" means this Application, Consent and the Schedules attached to it including any amendments thereto.
- d) "Applicable Laws" means any codes, statutes, regulations, permits, licenses, orders and directives of any governmental authority having jurisdiction.
- e) "Claims" means any and all losses, costs, expenses, demands, suits, fines, penalties, damages, actions and/or causes of action.
- f) "Contaminated Material" has the meaning given to it in Article 8 herein.
- g) "Crossing Area" means the area of the Lands outlined on the first page of this Consent and in Schedule A where Grantee's Facility crosses the Lands and/or where Grantee's Work and/or Activities are taking place.
- h) "Emergency" means an unexpected situation that could endanger life or cause substantial property or environmental damage that requires immediate action.
- i) "Facility" means any structure, highway, private road, railway, irrigation ditch, drain, drainage system, sewer, dike, telephone line, telegraph line, telecommunication line, and line for the transmission of electricity or pipeline for the transmission of hydrocarbons or any other substance.
- j) "Grantee's Facility" means the Facility to be constructed by Grantee upon, above or below the Lands within the Crossing Area.
- ("Grantee Group" means Grantee, its affiliates and subsidiaries and each of their employees, directors, officers, agents, representatives, contractors, subcontractors, suppliers and service providers (including any self-employed persons) at any tier, that performs any portion of the Work and/or Activities on the Lands.
- "Grantee" means the owner of proposed facility and/or Activities requesting consent as identified on the first page of this Consent.
- m) "Grantor Indemnified Parties" has the meaning given to it in section 10.2 herein.
- n) "Grantor's Representative" means a person who is authorized to act on behalf of Grantor and includes, but is not limited to, the person identified as the Grantor's Representative on Page 1 of this Consent.
- o) "Ground Disturbance" means any work, operation or activity that results in the penetration of the ground to any depth.
- p) "Horizontal Directional Bore" (HDB) means a horizontal directional bore that meets ALL of the following:
 - (a) The designed horizontal distance of the crossing must be less than or equal to 500 ft (150 m) in length
 - (b) The depth of the pipeline installation must be limited to 25 ft (8 m) to the center (cross-section) of the pilot hole and measured to the corresponding surface location
 - (c) Straight alignment in the vertical plane
 - (d) Pilot bit is steerable and trackable
- q) Horizontal Directional Drill (HDD) means a horizontal directional installation that DOES NOT meet one or more of the criteria for an HDB.
- r) "Grantor's Lands" means the lands that Grantor has an interest as (a) a registered owner, and/or (b) in cases where Grantor is not a registered owner of the Lands, an interest in the Lands including without limitation, by easement, right-of-way or lease between Grantor and the registered owner of the Lands.
- s) "Party" means Grantor or Grantee to this Consent.
- t) "Parties" means collectively Grantor and Grantee.
- u) "Term" means the term of the Consent as set out on page 2 of this Consent.
- v) "Work" means any and all activities performed by Grantee Group on the Lands, including the Crossing Area, and more particularly described on the first page of this Crossing Application and in Schedule A.

Rev 2 Revision date: June 27, 2024 Page 4 of 4



Schedule B,

Additional Required Terms and Conditions for Commercial Applicants

Schedule B does not apply to permanent installations and temporary activities for private use on private land where the landowner is Grantee.

GRANTOR'S RIGHTS

- a) Grantor reserves the right to charge Grantee for any utility costs incurred by Grantor for the provision of utility services to Grantee's Facilities, which charges Grantee shall pay within 30 days. Grantee may, at Grantor's option and at Grantee's sole cost, be required to install its own utility metering device(s).
- b) Where cathodic protection or AC mitigation monitoring is required by Grantor as a result of Grantee's proposed installation, Grantor shall design, install and thereafter maintain a cathodic protection/AC mitigation test station(s) for Grantor's Facility in the Crossing Area. Grantor may require Grantee to reimburse Grantor for all reasonable costs incurred by Grantor in respect of the design and installation of such cathodic protection/AC mitigation test station(s).
- c) The costs associated with the location and identification of Grantor's Facility and/or the supervision or monitoring of Work and/or Activities in the Crossing Area shall not be charged to Grantee for short term Work and/or Activities completed within three working days. However, if Grantee's Work extends past three working days, such costs shall be charged to Grantee, at Grantor's sole discretion.

ENVIRONMENTAL OBLIGATIONS

Notwithstanding anything contained within the Consent, if at any time during the Work, Grantee Group suspects, encounters or causes, on the Lands, including the Crossing Area, any contaminant, pollutant, waste, hazardous material, toxic substances, radioactive substances, petroleum or its derivatives, by-products or other hydrocarbons, dangerous substance or dangerous goods all as defined or identified in or pursuant to any Applicable Laws ("Contaminated Material"), Grantee shall, at its sole cost and expense:

- a) Promptly notify Grantor of the suspected Contaminated Material;
- b) Where Grantee Group's Work and/or Activities causes a release of Contaminated Material, Grantee shall at its sole cost and expense:
 - Excavate any suspected (but not yet confirmed) Contaminated Material only to the extent reasonably required to complete the Work and/or Activities and stockpile such Contaminated Material on a bermed impermeable liner or contain it in a containment bin suitable for holding Contaminated Material;
 - (ii) Cause samples of the Contaminated Material to be taken of any stockpiled soils, the walls and base of the excavation and analyzed by a qualified testing laboratory and provide a copy of the results of each sample tested, including all associated data from each sample tested, to Grantor;
 - (iii) Remove and dispose of the Contaminated Material at an approved facility in accordance with Applicable Laws and backfill impacted areas with clean soil provided such removal of Contaminated Material does not adversely impact Grantor's Facility. Grantor shall determine in its sole discretion if removal of Contaminated Material by Grantee may adversely impact Grantor's Facility and if so, will take any necessary steps to protect its Facility so that Grantee can perform its obligation set out in this clause;
 - (iv) Be liable for any Contaminated Material attributable to Grantee or Grantee Group while accessing or making use of Grantor's property, including the Crossing Area, or pertaining to Grantee's Work and/or Activities and Grantee agrees to indemnify Grantor for any costs, claims, losses or damages which Grantor incurs or suffers or becomes liable for arising from such Contaminated Material; and
 - (v) Be responsible and liable for notifications and follow-up actions under the Applicable Laws, pertaining to its access, use and Work and/or Activities on Grantor's Lands, including the Crossing Area.
- c) For greater certainty, costs and expenses contemplated in this section shall include such costs and expenses associated with the excavation, handling, containment, storage, treatment, testing, removal, transport and disposal of the Contaminated Material.
- d) Grantee Group shall not, without the express written permission of Grantor, spread any fill material, including without limitation, soil, slurry from hydro-vacuuming or otherwise, over the Lands, including the Crossing Area, or remove soils from Grantor's Lands, including the Crossing Area. Such permission may be denied by Grantor at its sole discretion.
- e) If Grantor permits Grantee to place or spread topsoil fill material on the Lands, including the Crossing Area, then Grantee does so at its own cost and Grantee acknowledges and agrees it shall only use clean topsoil fill material. Notwithstanding anything contained herein, Grantor shall not be responsible for or liable to Grantee if:
 - (i) the topsoil fill material contains Contaminated Material resulting in contamination to or upon the Lands including the Crossing Area; or
 - (ii) if the topsoil fill material, including the spreading or placement of such topsoil fill material on the Lands including the Crossing Area, causes or results in ground subsidence, weeds or other vegetation, soil borne disease, erosion or otherwise impacts the Lands including the Crossing Area.

INSURANCE

- At all times during the term of this Consent (the "Term") [and for so long thereafter as a Claim related to this Consent is possible under applicable statutes of limitations], Grantee, individually or through a member of the Grantee Group shall maintain at its own expense the insurance coverage outlined below, in each case with insurers having financial security ratings of at least "A-" by AM Best or "A" by Standard & Poor's and which are authorized to do business where Work is performed and in all other applicable jurisdictions as specified below.
 - a) Workers' Compensation and/or Occupational Disease coverage that fully complies with all applicable workers' compensation laws or regulations in all state(s) where Work is to be performed, where Grantee Group's employees who perform Work reside, and in all states where Grantee Group members who perform Work are domiciled. As applicable, coverage shall include an alternate employer's endorsement and voluntary compensation endorsement.
 - b) **Employer's Liability** coverage with limits of one million dollars each accident, one million dollars disease each employee, and one million dollars disease policy limit.
 - c) Commercial General Liability coverage with a limit of five million dollars for each occurrence for bodily injury and property damage arising out of or relating to activities under this Consent. The policy shall include coverage for personal and advertising injury, contractual liability addressing indemnification under this Consent, cross liability, severability of interests, products and completed operations, limited time element pollution, and as applicable, shall provide coverage for explosion, collapse, and underground hazards ("XCU").

Rev 2 Revision date: June 27, 2024 Schedule B



- d) As applicable, Commercial Auto Liability covering all vehicles used in connection with this Consent with a combined single limit of two million dollars for injury or death of one or more persons or damage to or destruction of property as a result of each accident.
- e) **Umbrella or Excess Liability** coverage with a limit of two million dollars per occurrence excess of required insurance in b), c), and d) above on a "follow form" basis with coverage at least as broad as the underlying policy terms and conditions.
- f) As applicable, All Risk Property Damage insurance on a replacement cost basis covering loss of or damage to property owned or leased, or in the care custody and control by the Grantee Group or for which the Grantee Group has otherwise assumed responsibility for loss or damage under the terms of this Consent.
- 2. **Insurance Limits**. Subject to the total required amount of insurance for each individual insurance coverage requirement herein, the amounts of insurance specified in the foregoing sections may be satisfied through a combination of primary and excess insurance limits.
- **Additional Insured, Subrogation Waiver, Policies as Primary**. Grantee shall ensure that each insurance carrier providing coverage hereunder provides (in each case arranged to provide the maximum benefit to Grantor, the following:
 - a) Grantor shall be added as additional insured in insurance policies under Section 1 c), d) and e).
 - b) Waiver of insurers' rights of recovery, contribution, subrogation, set-off or counterclaim, in favor of Grantor, in all policies of insurance under this insurance article and including all applicable third-party liability policies, property insurance policies and marine insurance policies, arising out of or related in any way to this Consent.
 - c) That coverage, in all of Grantee Group's insurance policies (whether such policies are primary, umbrella or excess) under this insurance article or arising out of or related to this Consent in any way, shall be written to respond on a primary and non-contributory basis irrespective of any other applicable insurance otherwise available to Grantor under this Consent.
- 4. **Notice of Cancellation**. Insurance maintained by Grantee Group shall not be canceled without 30 days prior written notice being furnished to Grantor.
- 5. **Evidence of Insurance**. Upon request of this Consent, and on an annual basis thereafter until this Consent is terminated, Grantee shall provide to Grantor (or Grantor's designated Representative) Certificate(s) of Insurance on standard forms regularly accepted in the industry certifying Grantee's compliance with this insurance article and specifically identifying coverage extensions and endorsements required herein. In the event of a reduction in Grantee Group's insurance limits during the Term which may otherwise reduce the limits of insurance required to comply with this insurance article, the Grantee shall promptly provide Grantor with notice of same, and immediately thereafter secure such additional insurance as is required to comply with the terms of this insurance article. Grantor's (or Grantor's Representative's) acceptance of certificates or correspondence associated thereto does not constitute a waiver, release or modification of the requirements under this insurance article. "Certificate Holder" shall be each entity identified as a Grantor under Grantor information on Page 1 of this Consent.
- 6. Failure to Maintain. In the event Grantee fails to comply with insurance requirements under this insurance article, such failure shall constitute cause for immediate termination of this Consent by Grantor in addition to any other rights available to Grantor at law or in equity. At its sole discretion, Grantor may, but shall not be obligated to, obtain such insurance for Grantor's sole benefit as Grantor deems necessary to address any failure on the part of the Grantee Group to obtain the insurance required pursuant to this insurance article. Any cost thereof shall be payable by the Grantee to Grantor on demand and Grantor may, at its election, deduct the cost thereof or set-off from any monies which are due or may become due to Grantee. No liability shall attach to Grantor for any decision on the part of Grantor to forego the purchase of additional insurance under this Section 6, nor does Grantor's decision not to purchase additional insurance pursuant to this Section 6 constitute a waiver, release or modification of the requirements under this Section 6, or constitute a statement by Grantor that Grantee's insurance coverage at any time during the Term hereof is in compliance with the requirements under this insurance article.
- 7. **Insurance Costs.** Grantor will not be responsible for any premiums, surcharges, supplemental calls, penalty payments, deductibles, self-insured retentions, self-insurance or any other costs for the insurance provided by or on behalf of Grantee in accordance with this insurance article.
- 8. Compliance with Applicable Laws. If it is judicially determined that the monetary limits of the insurance required herein do not conform with Applicable Laws, it is agreed that Grantee shall take whatever steps are necessary, at its own expense, to ensure said insurance shall conform to the greater of the minimum monetary limits and other provisions in such law, or the limits specified herein.
- **9. Effect on Indemnity Obligations**. Except as required by Applicable Laws, Grantee's compliance with the obligations under this insurance article shall in no way limit or replace the indemnity and other obligations of Grantee contained elsewhere in this Consent.
- 10. Indemnities to be Supported by Insurance. To the fullest extent required by certain Applicable Laws and not prohibited by other Applicable Laws, Grantee agrees to obtain and maintain, for the benefit of the Grantor, as indemnitee, types and amounts of insurance coverage at least equal to the insurance requirements set forth in this insurance article of this Consent, in each case to cover the entire scope of the release, indemnity, defense, and hold harmless obligations assumed in Liability and Indemnity. All insurance required under this insurance article is in support of Grantee's respective release, indemnity, defense, and hold harmless obligations in addition to, and independent of, any other insurance requirements contained in this Consent.
- 11. As applicable, Louisiana Employees. With respect to a Work Release Contracts which provide for Work to be performed in Louisiana (including, without limitation, its offshore waters), in all cases where Grantee Group's employees (defined to include Grantee Group's and its Subcontractor's direct, borrowed, special, or statutory employees) are covered by the Louisiana Workers' Compensation Act, La. R.S. 23:1021 et seq., Grantor and Grantee agree that all Work and operations performed by Grantee Group's employees pursuant to any and all Work Release Contracts are an integral part of and are essential to the ability of Grantor to generate Grantor's goods, products, and Work for the purpose of La. R.S. 23:1061 (A) (1). Furthermore, Grantor and Grantee agree that Grantor is the statutory employer of Grantee Group's employees for purposes of La. R.S. 23:1061 (A) (3). However, irrespective of Grantor's status as the statutory or special employer (as defined in La. R.S. 23:1031 (C)) of Grantee Group's employees, Grantee shall remain primarily and fully responsible for the payment of Louisiana workers' compensation benefits to or for Grantee Group's employees, and shall not be entitled to seek contribution for any such payments from Grantor.

Rev 2 Revision date: June 27, 2024 Schedule B





Schedule C, Intentionally Left Blank

Rev 1 Revision date: Dec 4, 2024 Schedule C



Schedule D, **Consent Deviation Addendum**

On-Site Consent No.:

It is hereby acknowledged that the following approved deviations are agreed to by the Parties as they apply to the requirements as set forth in Schedule A(s) in "Crossing and Encroachment On-Site Application and Consent" referenced in this deviation addendum. All other terms and conditions of the "Crossing and Encroachment On-Site Application and Consent" remain in force.

NOTE: Engineering approval is required for a technical specification deviation.

Rev 1

proved Deviations					
9	Schedule	GPS of Activity	Existing Requirement	Approved Deviation	
1		lat:			
		long:			
		Tong.			
Authorization:		Approver name or preappro	ved deviation #:	Date:	
2		lat:			
		long:			
Authorization:		Approver name or preapprov	ved deviation #:	Date:	
3		lat:			
		long:			
Autho	rization:	Approver name or preapprov	ved deviation #:	Date:	
Authorization.		Approver name or preapprov	——————————————————————————————————————		
4		lat:			
		longi			
		long:			
Authorization:		Approver name or preapprov	ved deviation #:	Date:	
5		lat:		<u> </u>	
		iat.			
		long:			
Autho	rization:	Approver name or preapprov	 ved deviation #:	Date:	
Agreed to by Grantee Per					
	Print name and title				
Enbridge Authorization					
	Agreed and consented this day of 20				
Grantor Per					
	Print name and title				

Revision date: Dec 4, 2024 Schedule D